



DEVELOPMENT PLAN

## THE NGONG ROAD FOREST

#### CONTENTS

- About the Ngong Road Forest
- Sections of the Ngong Road Forest
- Functions of the Community Forest Association (CFA)
- Plans
- Problems Faced
- **Accomplishments**
- Planned Activities
- How You Can Help



"It's really amazing. You plant a seed; it germinates and looks so fragile, and within a very short time it becomes a huge tree. It gives you shade and if it's a fruit tree it gives you fruit... to build and transforms lives..."

Prof. Wangari Maathai



## ABOUT THE NGONG ROAD FOREST

- Situated in the outskirts of Kenya's capital city, Nairobi. This remarkable geographical location gives the forest a unique role in Nairobi and Kenya.
- The Forest covers an area of 1224 Ha and is managed by the Kenya Forest Service and the Ngong Road Forest Association, a Community Forest Association formed under the Forest Act of 2005.
- It is divided by the Ngong Road into two main sections, the Miotoni Section to the North West and the Racecourse and Kibera section to the South East. These sections in turn are divided by the Southern Bypass, which is currently under construction.



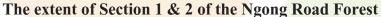
## ABOUT THE NEONE ROAD FOREST





## SECTIONS OF THE NGONG ROAD FOREST







## WETLANDS IN THE REORG ROAD FOREST





## WETLANDS IN THE REONE ROAD FOREST



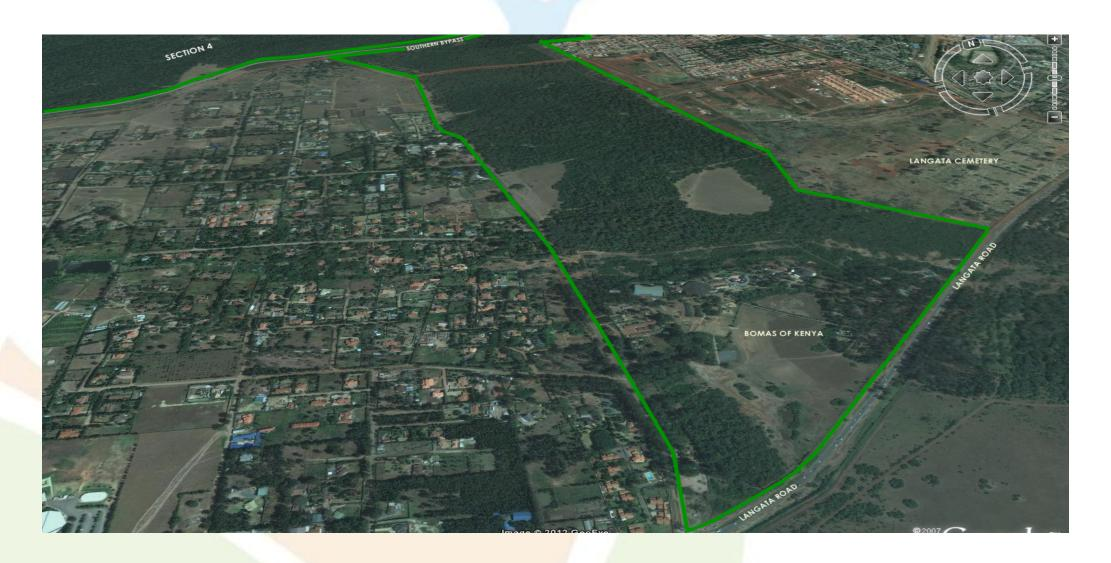


## SECTIONS OF THE NGONG ROAD FOREST





## SECTIONS OF THE NGONG ROAD FOREST





The extent of Section 5 of the Ngong Road Forest

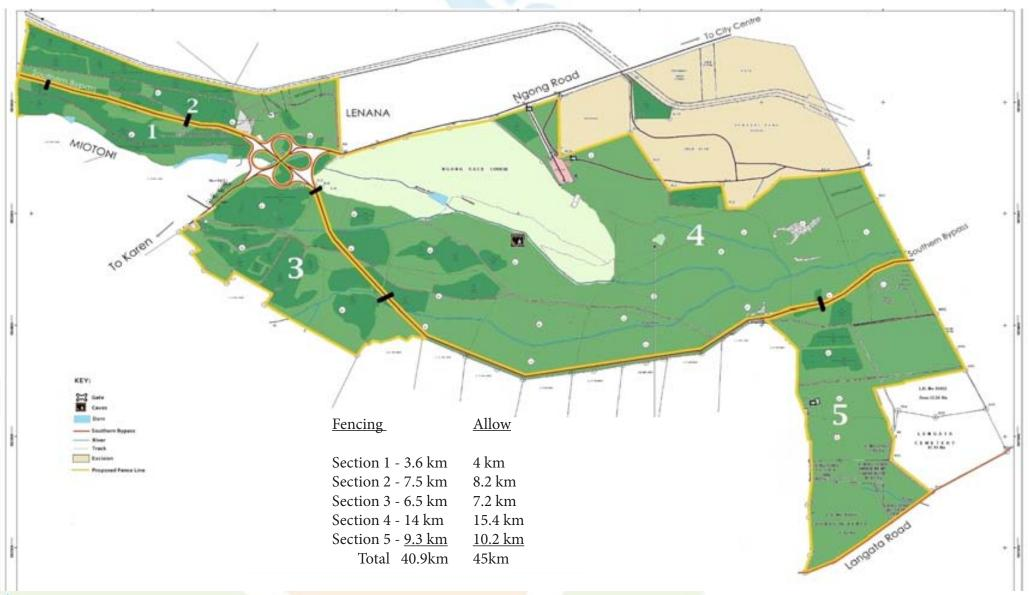
## FUNCTIONS OF THE CFA

- Protect, conserve and co-manage forest;
- Formulate and implement forest programs consistent with the traditional forest user rights of the community concerned;
- Assist the Service in enforcing the provisions of this Act and any rules;
- With the approval of KFS Management Board, enter into partnerships with other persons for the purposes of ensuring the efficient and sustainable conservation and management of forest;
- Keep KFS informed of any developments, changes and occurrences within the forest which are critical for the conservation of biodiversity;
- Act for the efficient conservation and management of the forest.



- The *vision* of the plan is to make Ngong Road Forest safe and secure, and a world class example of sustainable forest management and conservation.
- The *goal* is to achieve and sustain a well and safe conserved Ngong Forest through stakeholder's participation for provision of goods and services for the city residents.
- The *plan* is to moderate the participation of stakeholders, besides ensuring that the implementation leads to sustainable management of the forest.
- As shown, the Forest has been divided into five zones as it is divided by the roads crossing the Forest.
- This Management Plan covers a five year period starting from 2015 2019.









Each Kilometre of Electric Fence - Ksh 1,500,000

Management of 1 kilometre per month: Ksh 6,000

1 person costs: Ksh 30,000 per month and can patrol 5Km

Total Budget required for fencing - Ksh 68 million

Total Budget required for fence maintenance and patrolling:

Total of Ksh 10 million per year

2 year budget: Ksh 68 million + Ksh 20 million = Ksh 88 million

Income Projections after 2 years – Ksh 500,000 per month from visitors revenue.

Income from Planned Activities overleaf –

Total projected income Ksh 1,000,000 per month or Ksh 12million per annum



## TENGING OF SECTION



NGONG ROAD FOREST ASSOCIATION

Fencing & Securing of Section 1 of the Ngong Road Forest

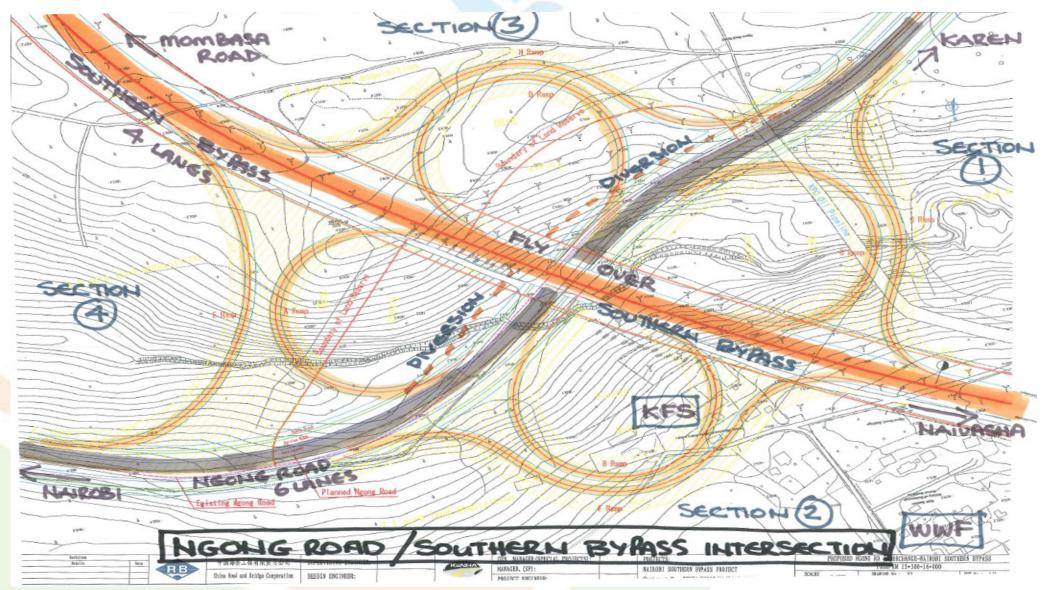
## TENGE OF SECTION







### SOUTHERN BYPASS & NGONG ROAD INTERSECTION



Construction of the Southern Bypass and Expansion of the Ngong Road that required deforestation



### SOUTHERN BYPASS & NGONG ROAD INTERSECTION



Illustration showing a Proposed Rope Bridge along the Southern Bypass



**Bush babies cross Rope Bridge** 



Construction of the Underpasses along the Southern Bypass



A use of the Underpasses



### PROBLEMS FACED

- Dense population surrounding the forest has led to high demands on forest resources. These demands include; fuel wood, water, bee keeping, eco-tourism, recreation and grazing pasture;
- Some criminals use the forest as a place of refuge and commit opportunistic attacks on visitors. Leading to reduction of the number of visitors to the forest;
- The threat posed by greedy potential developers claiming sections of the forest;
- The forest is susceptible to forest fires during dry periods;
- Poaching of game;
- Lantana camara and other invasive weeds grow too vigorously, endangering indigenous plants and trees.
- Wetlands problems, including land fill and the spread of invasive species such as Phragmyties.



# PROBLENS FACED



The images show results of reoccurring poaching in the Ngong Road Forest





## PROBLENS FACED



Protection of Wetlands - The recent interference of the Lower Dam without EIA or NEMA approval



Phragmities require management control - One of the issues facing the section of Wetlands System



Aerial view of the Lower dam in Section 1 of the Ngong Road Forest

NGONG ROAD FOREST ASSOCIATION

## PROBLEMS FACED





Illegal cutting down of trees for firewood collection





**Dumping by the Contractor along the Southern Bypass** 



## PROBLEMS FACED





Map illustrating illegal allocations of the Ngong Road Forest

# ACCOMPLISH TS



Land Theft - Attempted excision of Forest Reserve







Map illustrating the attempted excision of Forest Reserve

- Fencing of Section 1 of the Ngong Road Forest;
- Planting of 7000 trees in the Forest since 2003;
- Historical work and co-ordination with KFS to commence re-forestation plans in the Miotoni section;
- Prevention of blatant theft of KFS land;
- Prevention of poaching within the forest;
- Production of NRFA Management Plan and Management Agreement;
- Formation of the NRFA and co-ordination of the Stakeholders;
- Encouraging residents to understand the Environmental and Land Laws, and attempting to restore environmental damage.



## ACCONPLISHENTS



Chairman of the Ngong Road Forest handing over briquette machine to the Community



Wooden Briquette Machine



Briquettes made by the Community drying out at the Sanctuary Trust.

Briquettes are made from biodegradable waste materials such as paper, fallen wood or branches, leaves and other waste materials.

They are a good alternative of fuel for the Community. This helps reduce deforestation



NGONG ROAD FOREST ASSOCIATION

#### COMMUNITY

- To provide Employment
- To provide Income
- To provide Training



Community: Training in Entrepreneurship



Community: Learning how to use the briquette machine

### TRAINING

- Anti Stock Theft Training
- Community Scouts Training
- Forest Training Centre



**Watch Tower** 



**Education Centre** 

#### RESEARCH

- Biodiversity Monitoring
- Forest Monitoring
- Wetlands Monitoring



**Upper Dam - Section 1** 



Lower Dam - Section 1



**Ngong Race Course - Section 4** 



### COMMERCIAL





Existing Road Camp for the China Road & Bridge Corporation



- Rehabilitate the Road Camp to a Man made Lake and Lakeside Coffee Shop
- NSCHIS FOREST DANI CONTROL SHOW AND CO

- Fund Raising Activities
- Rental of Meeting/ Training Rooms
- Tree Nurseries



#### PRODUCTION



Community: Soap Making

- Alternative Fuel
- Bee Keeping
- Butterfly Farming
- Carving
- Candle Making
- Cut & Carry Animal Feeds
- Fish Farming
- Fallen Firewood Collection
- Harvesting of Forest Products
- Mushroom Farming
- Phragmitites Weaving
- Soap Making

Weaving

NGONG ROAD FOREST ASSOCIATION



Community: Bee Keeping



Comminuty: Candle made from Bee Wax

#### SHOP SELLING



Community: Skin care products from Bee Wax



- Candles
- Carvings from fallen or sustainable wood
- Honey
- Soap

### RECREATIONAL ACTIVITIES



Forest Walk by Students



**Environmental Education** 



Chase Bank: Charity Walk

- Bird Watching
  Boating
  Canopy Walks
  Competitions
  Cycling
  Eco-Tourism
  Fishing
- Forest Walk
  Horse Riding
  Jogging Tracks
  Marathon Course
  Picnic Sites
  Rope Park
  Team Building



\*Mendeyeyeva St. Ufa, Russia

Proposed Rope Park



**Bird Watching: Crowned Eagle** 



**Visitors: Marathon Course** 



## FON YOU CAN HELP

- Donate and support our plan to fence, protect and manage all of the Ngong Road Forest.
- Donate and support Educational Projects including Training of the Community.
- Create awareness of the forest environment and sustainable activities.
- Participation in ongoing projects as shown overleaf.



## PROJECT THAT WELD HELD WITH

Projects within the forest, include:

- Protection and enhancement of the wetlands i.e Upper dam, Lower dam & the Race Course Dams;
- Re-forestation Projects;
- **Eco-tourism Projects**;
- Recreation Projects E.g. Bike tracks, Rope parks, Forest canopy walks, Horse riding, Team building areas, Bird watching, Sponsorship of Competitions.
- **Production and Community Projects** E.g. Alternative fuels, Bee keeping, Harvesting of forest products, Tree nurseries and more.
- Commercial Projects E.g. Lakeside Coffee Shop, Rental of meeting rooms & Training facilities, Rental of campsites.
- Research Projects E.g. Forestry, Wetlands, Biodiversity.



## STARLEGIDERS











Community Based Organisation





### DORORS

















PARBAT SIYANI



Miotoni Residents







Carpet World

Adder Co. Ltd



